Tropical Life Sciences Research, 22(2), 45-64, 2011

Avian Diversity and Feeding Guilds in a Secondary Forest, an Oil Palm Plantation and a Paddy Field in Riparian Areas of the Kerian River Basin, Perak, Malaysia

¹Nur Munira Azman^{*}, ¹Nurul Salmi Abdul Latip, ¹Shahrul Anuar Mohd Sah, ²Mohd Abdul Muin Md Akil, ¹Nur Juliani Shafie and ¹Nurul Liyana Khairuddin

¹School of Biological Sciences, Universiti Sains Malaysia, 11800 USM Pulau Pinang, Malaysia

²Center for Drug Research, Universiti Sains Malaysia, 11800 USM Pulau Pinang, Malaysia

Abstrak: Kajian kepelbagaian dan kumpulan pemakanan burung di tiga habitat berbeza (hutan sekunder, kelapa sawit dan sawah padi) telah dijalankan di kawasan riparian Lembangan Sungai Kerian, Perak, Malaysia. Tinjauan melalui kaedah *point-count* dan pemasangan jaring kabut (*mist-netting*) telah digunakan untuk menentukan kepelbagaian burung dan kelimpahannya. Sebanyak 132 spesies burung daripada 46 famili telah direkodkan di 3 habitat tersebut. Kepelbagaian spesies diukur melalui indeks kepelbagaian Shannon's dengan catatan masing-masing sebanyak 3.561, 3.183 dan 1.042 di hutan sekunder, sawah padi dan kelapa sawit. Kepelbagaian tumbuhan dan struktur habitat merupakan penentu utama kehadiran bilangan spesies burung di sesuatu kawasan. Kelimpahan relatif kumpulan pemakanan insektivor, insektivor-frugivor dan frugivor adalah lebih banyak di kawasan hutan berbanding di kawasan penanaman monokultur. Sebaliknya, kelimpahan relatif kumpulan pemakanan karnivor, grainivor dan omnivor adalah tinggi di kawasan kelapa sawit atau sawah padi menghasilkan penurunan spesies burung dan perubahan taburan kumpulan pemakanan burung.

Kata kunci: Hutan Sekunder, Tanaman Kelapa Sawit, Sawah Padi, Kumpulan Pemakanan, Jenis Habitat, Kawasan Riparian

Abstract: The diversity and the feeding guilds of birds in three different habitats (secondary forest, oil palm plantation and paddy field) were investigated in riparian areas of the Kerian River Basin (KRB), Perak, Malaysia. Point-count observation and mistnetting methods were used to determine bird diversity and abundance. A total of 132 species of birds from 46 families were recorded in the 3 habitats. Species diversity, measured by Shannon's diversity index, was 3.561, 3.183 and 1.042 in the secondary forest, the paddy field and the oil palm plantation, respectively. The vegetation diversity and the habitat structure were important determinants of the number of bird species occurring in an area. The relative abundance of the insectivore, insectivore-frugivore and frugivore guilds was greater in the forest than in the monoculture plantation. In contrast, the relative abundance of the study show that the conversion of forest to either oil palm plantation or paddy fields produced a decline in bird diversity and changes in the distribution of bird feeding guilds.

^{*}Corresponding author: munirazman86@gmail.com

[©] Penerbit Universiti Sains Malaysia, 2011

Keywords: Secondary Forest, Oil Palm Plantation, Paddy Field, Feeding Guild, Habitat Types, Riparian Area

INTRODUCTION

Many forested areas worldwide have been converted to agricultural uses (Rappole & McDonald 1994; Danielsen & Heegaard 1995; Dobson *et al.* 1997; McMorrow & Talip 2001; Zhijun & Young 2003; Aratrakorn *et al.* 2006). As a result, the loss of habitats used by wildlife for shelter, breeding and feeding has become a major problem. Habitat loss can threaten wildlife populations and can eventually lead to extinction. Deforestation also causes changes in animal feeding guilds because of alterations in the structure of the food web. The diversity of fruit trees decreases in modified forested areas (Harris & Pimm 2004). This decrease produces changes in the distribution of feeding guilds (Gray *et al.* 2007).

The most threatened groups of fauna are those that are "totally dependent" on forest. Species tolerant to habitat change, the "survivor" groups, are less likely to decline (Harris & Pimm 2004). The totally dependent species have a low tolerance for habitat change. The factors responsible for this low tolerance include the relative inability of these species to colonise required habitat or to adapt to new habitat, as well as changes in dietary guilds (Lim & Sodhi 2004). Birds were selected for this study because they are best suited for studies of the patterns of change in feeding guilds. They are tolerant of habitat change, and they show a wide range of feeding guilds (Johns 1991).

To date, studies of avian feeding guilds in different habitats resulting from land conversion have not been conducted (Gray *et al.* 2007). The study of avian feeding guilds is important for understanding the complexity of ecosystem structure and for providing updated information on each type of habitat in the ecosystem. In Malaysia, the human demands for food, raw materials and residential areas have produced a loss of natural vegetation. Buildings and monocultures, such as oil palm plantations and paddy fields, have replaced the natural vegetation. Good management practices should be implemented to sustain both ecosystem stability and human demand.

This study examined three habitat types: secondary forest, oil palm plantation and paddy fields. The study areas were located along the Kerian River, Perak, Malaysia. Each habitat represented the dominant form of land use along a different section of the river. The secondary forest occurred in the upstream area, the oil palm plantations were along the middle section of the stream and the paddy fields were located in the downstream area. These three habitats were also selected to show how changes in species can occur if a forested area is converted to oil palm plantation or to paddy fields. The relative abundance of each avian feeding guild was expected to differ between natural vegetation and monoculture as the avian species diversity declined with habitat change (Waltert *et al.* 2004). Thus, the occurrence of different feeding guilds should differ among the three habitat types.

Natural vegetation in a forested area includes a wide range of trees of different species, sizes and heights. This diverse vegetation creates several



canopy layers. Different avian species inhabit different niches in each storey. For example, the upper storey is mainly occupied by warbler species, whereas the ground layer is occupied by babbler (Timaliidae) species (Robson 2008). This pattern is different from that occurring in monoculture areas, such as oil palm plantations and paddy fields. Both of these habitats are dominated by single plant species. The size and the height of trees in the monoculture areas are uniform and therefore offer only limited variation in the canopy layer. Moreover, the number of feeding niches is small, and the available niches can only be occupied by certain species. For these reasons, the number of species in monoculture areas is less than that found in natural vegetation.

The objectives of this study were to identify the variation in diversity and the changes in the feeding guilds of bird species that resulted from the conversion of a forested area to a monoculture. We hypothesised that the diversity and the percentage of feeding guilds (e.g., carnivore, insectivore, frugivore and granivore) would change between natural vegetation (represented by secondary forest) and monoculture (oil palm and paddy field) owing to differences in the vegetation characteristics, the level of human disturbance and the factors affecting shelter, breeding and food availability.

MATERIALS AND METHODS

Study Site

The Kerian River Basin (KRB) is located in northern Peninsular Malaysia (Fig. 1). It forms the boundary between Kedah and Perak. The Kerian River passes through three major districts: Bandar Baharu in Kedah, and Kerian and Larut Matang in Perak. Secondary forest is found primarily in the upper part of the KRB, whereas oil palm plantations and paddy fields are among the chief agricultural plantations found in the KRB. Three habitat types were sampled: secondary forest (upstream), oil palm plantation (middle section of the stream) and paddy field (downstream).

Secondary forest

The secondary forest was located near the upper riparian areas of the KRB (5.2631° N, 100.8217° E) at 180 m above sea level. The study site of 19.62 ha was located within 600 ha of secondary forest area. The information given by villagers indicated that this forest was logged over 20 years ago. The vegetation in the forest is dominated by trees belonging to the family Dipterocarpaceae and by the stemless palm, bertam (*Eugeissona tristis*). Several other habitat types, such as rubber plantations and orchards, were located 20 km from the study site. An intact area of primary forest was adjacent to the secondary forest. Wild species inhabiting the primary forest frequently visited the secondary forest, especially during the fruiting season. These species included tiger (*Panthera tigris*), wild boar (*Sus scrofa*), sun bear (*Helarctos malayanus*), spectacled leaf monkey (*Trachypithecus obscurus*) and elephant (*Elephas maximus*). We identified the presence of these animals either from observations or pugmarks.

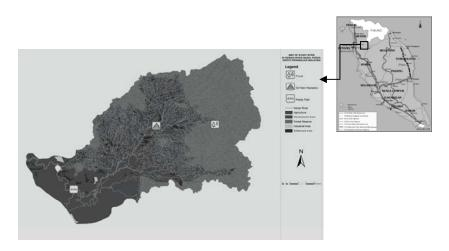


Figure 1: Study area in the Kerian River Basin on the border of Perak and Kedah states.

Oil palm plantation

The study site was located in the middle riparian area of the KRB (5.23° N, 100.6885° E and 20 m above sea level). It covered 18 ha within 550 ha of oil palm plantation. The 10-year-old plantation was converted from forested areas and was surrounded by roads and human settlements. Wild boars and buffalo (*Bubalus bubalis*) were commonly seen at the study site. Shrubs and weeds formed most of the ground vegetation. Workers were frequently seen harvesting oil palm fruits and applying fertilizer to the plants. The oil palm fruits were harvested every two weeks.

Paddy field

The paddy field site was located in the downstream section of the KRB (5.0949° N, 100.5307° E) in Bandar Baharu district, Kedah. The study site covered 19 ha and included more than 10 paddy plots. The paddy field was planted approximately 70 days before the first month of the sampling period. The crop was growing during the sampling period. The sampling period ended at the start of the harvesting season. During the growth of the paddy, pesticide and herbicides were used to prevent insects and weeds from harming the growth of the crop. In each paddy plot, a barn owl box was provided by the Department of Agriculture as a biological pest control measure.

Sampling

Bird community sampling methods

From February through April 2009, samples were collected monthly in each habitat type over four consecutive days. Mist-netting (132 hours of netting effort) was conducted only in the secondary forest and the oil palm plantation, whereas point-count surveys (24 individual surveys) were performed in each of the three

habitat types. The use of both methods in combination was expected to increase the number of bird species recorded (Zakaria & Rajpar 2010).

Bird point count surveys

A bird census was taken by the observer (the author) using the point-count distance-sampling method (Gibbons et al. 1996; Zakaria & Rajpar 2010). The species and number of individuals were recorded. The birds heard or seen were counted at 15 points separated by a distance of 150 m in the secondary forest and oil palm plantation and by a distance of 200 m in the paddy field (Gibbons et al. 1996). A different observation interval was chosen for the paddy field because the birds could be directly observed at a considerably greater distance in that habitat. An observation time of approximately 10 minutes at each stop allowed the detection of birds that were difficult to see, that seldom vocalised or that tended to fly rapidly. Precautions were taken to avoid recounting the same individuals at a given point. The surveys were conducted from 0700 h to 1000 h, during the period of greatest bird activity. No surveys were made on rainy or windy days. Only birds belonging to the families Accipitrinae, Apodidae, Hemiprocnidae and Hirundinae were recorded in flight. These observations were necessary because birds belonging to these families were rarely found perching on trees. The birds were identified based on Robson (2008). Each species was assigned to a feeding guild according to Wells (1999, 2007).

Mist-netting

Mist-netting was important because it served to confirm the bird species recorded during the point-count surveys and because it could capture individuals of wary species. In the secondary forest and the oil palm plantation, 10 mist nets were placed in areas where birds were frequently observed and heard during the point counts. Mist-netting was not used in the paddy field because the birds could be observed in open areas. Most of the birds occurring in the paddy field were easily observed and identified. The net locations were changed for each sampling visit. The nets were left open from 0700 h to 1800 h. They were checked frequently (every two hours) to ensure that the birds remained alive and in good condition. The captured birds were placed in cloth bags and subsequently measured. For each bird, the body weight, length of the tarsus, length of the wings, length of the mandible and total length were recorded using the procedures in Robson (2008).

RESULTS

Birds Observed

A total of 132 species of birds from 46 families were identified through the pointcount-survey (Table 1). The values of Shannon's diversity index were 3.561 for the secondary forest, 3.183 for the paddy field and 1.042 for the oil palm plantation. During the sampling period, unique bird species (those found only in one habitat type) were recorded most frequently in the secondary forest (53%). Unique bird species were less frequent in the paddy field (32%) and the oil palm plantation (15%). Other bird species were commonly seen in more than one

habitat type. Jaccard's coefficient indicated that similar bird species were present in the oil palm plantation and in the paddy field, whereas the secondary forest was the habitat in which most unique bird species occurred (Fig. 2).

A total of 399 individuals, belonging to 72 bird species and 30 families, were found in the secondary forest. The most abundant birds observed in the secondary forest were bulbuls (26.65%), followed by treeswifts (19.77%), flycatchers, robins and sharma (7.10% each), and minivets and iora (6.01% each). The bulbuls, belonging to nine species, fed on small berries, insects, small invertebrates and geckos. Whiskered treeswifts (*Hemiprocne comate*) and Greyrumped treeswifts (*Hemiprocne longipennis*) were usually seen individually or in a large flock perching on branches of tall trees. The Whiskered treeswifts were often seen perching at the tip of a branch, from which they would make frequent sallies. Flycatchers, robins, sharma, minivets and iora were usually spotted flying in medium-high forest strata (approximate height 15 m). Birds of the family Pycnonotidae (9 species) were recorded most often from the secondary forest, followed by Apodidae (6 species) and Timaliidae (5 species).

In the oil palm plantation, 248 individuals, belonging to 49 species and 30 families, were recorded. 86% of all the total bird species occurring in the oil palm plantation were also found either in the secondary forest or the paddy field. The four most abundant bird families observed were Pycnonotidae (21.59%), Muscicapidae (19.12%), Sturnidae (17.95%) and Halcyonidae (9.49%). The family Pycnonotidae was represented by the Yellow-vented bulbul (*Pycnonotus goiavier*), with 44 individuals. This species was usually seen hunting for insects within shrub areas. The Oriental magpie robin (*Copsychus saularis*), a member of the Muscicapidae, was the second-commonest species (35 individuals). These birds, known locally as *murai kampung*, were easily detected by their repeated songs. The largest bird family recorded from the oil palm plantation was Cuculidae (5 species), followed by Ardeidae (3 species) and Pycnonotidae (3 species).

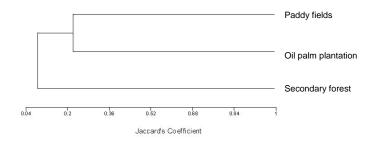


Figure 2: Dendrogram of Jaccard's coefficient of similarity between selected habitat types based on bird species composition.

Family	Scientific name		Feeding		
		SF	OP	PF	guild
Ardeidae	Egretta garzetta	-	-	+	Car
	Ixobrychus sinensis	-	-	+	Car
	Nycticorax nycticorax	-	-	+	Car
	Butorides striata	-	+	+	Car
	Ardeola baccus	-	+	+	Car
	Bubulcus coromandus	-	-	+	Car
	Ardeola speciosa	-	+	+	Car
	Ardea purpurea	-	-	+	Car
	Ardea alba	-	-	+	Car
	Mesophoyx intermedia	-	-	+	Car
	Ixobrychus cinnamomeus	-	-	+	Car
	Egretta sacra	-	-	+	Car
Accipitrinae	Pernis ptilorhynchus	+	-	-	Car
	Haliaeetus leucogaster	+	-	-	Car
	Spilornis cheela	+	+	+	Car
	Aviceda leuphotes	-	+	-	Car
	Elanus caeruleus	-	-	+	Car
	Haliastur indus	-	-	+	Car
Phasianidae	Gallus gallus	-	+	+	Omn
Rallidae	Amaurornis phoenicurus	-	-	+	Omn
	Gallicrex cinerea	-	-	+	Omn
Vanellidae	Vanellus cinereus	-	-	+	Car
Columbidae	Columba liva	-	-	+	Gra
	Treron vernans	+	-	+	Fru
	Streptopelia chinensis	-	+	+	Gra
	Geopelia striata	-	-	+	Gra
Tringinae	Actitis hypoleucos	-	-	+	Car
	Tringa stagnatilis	-	-	+	Car
Cuculidae	Zanclostomus curvirostris	+	-	-	Ins
	Cacomantis merulinus	+	-	-	Ins-fru
	Cacomantis sonneratti	+	-	-	Ins-fru
	Surniculus lugubris	-	+	-	Fru
	Eudynamys scolopaceus	-	+	+	Ins
	Rhopodytes diardi	-	+	-	Ins
	Centropus bengalensis	_	_	+	Ins

Table 1: Bird species and feeding guilds in three different habitat types in the Kerian River

 Basin (February–April 2009).

Family	Scientific name	F	Feeding		
		SF	OP	PF	guild
	Rhinortha chlorophaeus	_	+	_	Ins
	Rhopodytes tristis	_	+	_	Ins
Tytonidae	Tyto alba	_	_	+	Car
Strigidae	Otus lettia	-	+	_	Car
Apodidae	Ketupa ketupu	-	+	_	Car
	Aerodramus fuciphaga	+	_	-	Ins
	Aerodramus maximus	+	_	-	Ins
	Apus pacificus	+	_	+	Ins
	Apus affinis	+	+	+	Ins
	Collocalia esculenta	+	_	-	Ins
	Rhaphidura leucopygialis	+	-	_	Ins
Hemiprocnidae	Hemiprocne longipennis	+	-	_	Ins
Alcedinidae	Pelargopsis capensis	-	+	+	Car
	Halcyon smyrnensis	-	+	+	Car
	Halcyon coromanda	+	-	_	Car
	Cexy erithacus	+	-	_	Car
	Alcedo meninting	_	+	-	Car
Meropidae	Merops philippinus	_	_	+	Ins
	Merops viridis	+	_	_	Ins
Prionopidae	Tephrodornis gularis	+	-	_	Ins
Bucerotidae	Buceros rhinoceros	+	-	_	Omn
	Aceros undulates	+	-	_	Fru
Megalaimidae	Megalaima australis	+	-	_	Fru
	Megalaima mystacophanos	+	-	_	Fru
	Megalaima chrysopogon	+	-	_	Ins-fru
	Megalaima lineata	+	_	_	Ins-fru
Picidae	Meiglyptes tukki	_	+	_	Ins
	Meiglyptes tristis	+	_	_	Ins
	Dinopium javanense	+	_	_	Ins
	Picoides moluccensis	+	_	_	Ins-fru
	Micropternus brachyurus	_	+	_	Ins
	Picus puniceus	+	_	_	Ins
Eurylaimidae	Cymbirhynchus macrorhynchos	_	+	_	Ins
Hirundinidae	Hirundo rustica	-	_	+	Ins
	Hirundo tahitica	-	+	+	Ins
Pittidae	Pitta moluccensis	_	+	_	Car

Table 1: (continued)

Table 1: (continued)

Family	Scientific name	Habitat type			Fooding and
		SF	OP	PF	Feeding guild
Campephagidae	Pericrocotus divaricatus	+	-	_	Ins
	Pericrocotus speciosus	+	_	-	Ins-fru
	Coracina fimbriata	+	-	-	Ins
	Lalage nigra	-	-	+	Ins-fru
Aegithinidae	Aegithina tiphia	+	+	+	Ins-fru
Chloropseidae	Chloropsis sonnerati	+	-	-	Ins-fru
	Chloropsis cynopogon	+	-	-	Ins-fru
Pycnonotidae	Pycnonotus brunneus	+	+	-	Ins-fru
	Pycnonotus plumosus	+	+	-	Fru
	Pycnonotus atriceps	+	_	-	Ins-fru
	Pycnonotus goaivier	+	+	+	Ins-fru
	Pycnonotus simplex	+	_	_	Ins-fru
	Pycnonotus finlaysoni	+	_	_	Ins-fru
	Pycnonotus squamatus	+	_	-	Fru
	Pycnonotus cyaniventris	+	_	_	Fru
	Pycnonotus flaviventris	+	_	_	Ins-fru
	Criniger bres*	+	_	-	Ins-fru
Dicruridae	Dicrurus annectans	+	_	_	Ins
	Dicrurus annectans*	+	_	-	Ins-fru
Corvidae	Corvus splendens	_	_	+	Sca
	Corvus macrorhynchos	_	_	+	Sca
Oriolidae	Oriolus chinensis	_	+	+	Ins-fru
Irenidae	Irena puella	+	_	_	Ins-fru
Timaliidae	Stachyris poliocephala*	+	_	_	Ins
	Malacocincla malaccensis*	+	_	_	Ins
	Stachyris erythroptera*	+	_	_	Ins
	Macronus gularis	+	_	_	Ins
	Pelloerneum ruficeps*	+	_	_	Ins
	Erpornis zantholeuca*	+	_	_	Ins
Sylviidae	Orthotomus sutorius	_	+	+	Ins-fru
	Orthotomus atrogularis	+	+	_	Ins
Muscicapidae	Muscicapa dauurica	+	_	_	Ins
-	Cyornis tickelliae	+	_	_	Ins-fru
	Ficedula zanthopygia	+	_	+	Ins-fru
	Copsychus saularis	+	+	+	Ins
	Copsychus malabaricus	+	+	_	Ins
	Ficedula sp.	_	+	_	Ins

Table 1: (continued)

Family	Scientific name	Habitat type			Ecoding guild	
Family	Scientific hame	SF	OP	PF	Feeding guild	
	Luscinia cyane	+	_	_	Ins	
	Luscinia cyane*	+	-	_	Ins	
	Cyornis tickelliae*	-	+	_	Ins	
Rhipiduridae	Rhipidura javanica	-	+	+	Ins	
Monarchidae	Terpsiphone paradisi	+	-	_	Ins	
Motacillidae	Motacilla cinerea	+	-	_	Ins	
Laniidae	Lanius cristatus	+	-	+	Ins	
	Lanius tigrinus	+	_	_	Ins	
Sturnidae	Aplonis panayensis	-	+	+	Fru	
	Acridotheres fuscus	-	+	+	Ins-fru	
	Acridotheres tristis	_	+	+	Omn	
Nectariniidae	Arachnothera longirostra	+	+	_	Ins-nec	
	Arachnothera flavigaster	+	_	_	Ins-nec	
	Arachnothera chrysogenys	+	_	_	Ins-nec	
	Arachnothera affinis	+	_	_	Ins-nec	
	Cinnyris jugularis	-	_	+	Ins-nec	
Dicaeidae	Dicaeum percussus	+	_	_	Fru	
	Dicaeum trigonostigma	+	_	_	Fru	
	Dicaeum cruentatum	+	_	+	Fru	
	Dicaeum maculatus	+	_	_	Fru	
Passeridae	Passer montanus	_	_	+	Ins-gra	
Ploceidae	Ploceus philippinus	_	_	+	Ins-gra	
Estrildidae	Lonchura punctulata	_	_	+	Gra	
	Lonchura striata	+	_	+	Gra	
	Lonchura maja	_	_	+	Gra	
	Lonchura atricapilla	_	_	+	Gra	
Phylloscopidae	Phylloscopus borealis	+	_	_	Ins	
Cisticoladiae	Cisticola juncidis	_	_	+	Ins	
	Prinia flaviventris	+	_	+	Ins	

Notes: Car=carnivore; Omn=omnivore; Ins=insectivore; Nec=nectarivore; Fru=frugivore; Gra=grainivore; Sca= scavenger; *species missed by the point count method.

In the paddy field, 1277 individuals, belonging to 59 species and 30 families, were recorded. Flocks of birds were commonly seen during the census. The most-abundant bird groups were herons and egrets (29.09% each), followed by starlings and mynas (10.15% each), swallows (7.86%), sparrows (7.53%), munias (7.18%) and bulbuls (5.07%). These bird groups, exemplified by the Purple heron (*Ardea purpurea*), the Little heron (*Butorides striata*) and the

Eastern cattle egret (*Bulbulcus coromandus*), fed primarily on small mammals and various aquatic animals. The starlings, mynas and sparrows were associated with fruiting trees, houses and open areas, respectively. These species were commonly seen in large flocks of up to 20 to 25 individuals. Swallows and munias were commonly observed in the paddy plots. The largest bird family recorded from the paddy field was Ardeidae (12 species), followed by Columbidae (4 species) and Estrildidae (4 species).

Mist-netting

In the secondary forest, 53 birds, belonging to 26 species and 10 families, were mist-netted (Table 2). The Pycnonotidae (8 species; 50 individuals, 47.17%), Timaliidae (6 species; 18 individuals, 16.98%) and Muscicapidae (3 species; 8 individuals, 7.55%) were the dominant families. Most of the individuals caught using mist nets belonged to these three families. The Megalaimidae, Chloropseidae, Dicruridae and Estrildidae were the rarest families, with only one bird captured for each species (1.89%).

A total of 46 birds, belonging to 17 species and 12 families, were mistnetted in the oil palm plantation. The dominant family was the Pycnonotidae (3 species; 15 individuals, 31.61%), followed by the Muscicapidae (3 species; 10 individuals, 19.73%) and the Nectariniidae (2 species; 2 individuals, 2.34%). The six rarest families were the Strigidae, Picidae, Pittidae, Rhipiduridae, Laniidae and Sturnidae. Only one individual of each of these species was captured (1.17%).

These results show that mist-netting is more important in a habitat with complex vegetation than in a monoculture plantation. This difference is clear from the finding that eight species found in the secondary forest were not recorded through observation and were only identified through mist-netting. In contrast, most of the birds mist-netted in the oil palm plantation were also seen through observation, with the exception of one species, Tickell's blue flycatcher (*Cyornis tickelliae*). Furthermore, the study confirmed that mist-netting was not necessary in the paddy field because the areas were open and contained no obstructions that prevented the birds from being observed.

Feeding Guilds

Nine types of feeding guilds were identified in the study areas: the carnivore, omnivore, insectivore, insectivore-frugivore, insectivore-granivore, insectivore-nectivore, frugivore, granivore and scavenger guilds (Fig. 3). The secondary forest was dominated by insectivorous species (20%), followed by insectivore-frugivore (11.43%) and frugivorous species (6.29%). The families represented in these three most-frequent feeding guilds were primarily the Apodidae, Picidae, Pycnonotidae, Timaliidae and Muscicapidae. Granivorous and omnivorous species (0.57%) were the feeding guilds recorded least often in the secondary forest. The insectivore-granivore and scavenger guilds were absent from the secondary forest.

In the oil palm plantation, insectivores (8%) were the most-frequent feeding guild, followed by carnivores (6.29%) and insectivore-frugivores (4%). Granivore and insectivore-nectarivore (0.57%) were the least-frequent feeding

guilds in the oil palm plantation. The insectivore-granivore and scavenger guilds did not occur in the oil palm plantation.

In the paddy field, carnivorous species (12%) were dominant, followed by granivores (4%) and insectivore-frugivores (4%). Most of the carnivorous species belonged to the families Ardeidae and Acciptrinae. The insectivore-nectarivore guild (0.59%) was the rarest feeding guild in the paddy field.

DISCUSSION

Bird Diversity

The results of the study indicate that the bird diversity was greater in the forest than in the oil palm plantation or the paddy field. This result supports the conclusion of Waltert *et al.* (2004) that the number of bird species declines if forested areas are converted into agricultural areas. Two major consequences of the conversion of forest to commercial plantations have been identified: a decrease in bird richness and an increase in the number of wide-ranging, adaptable species (Aratrakorn *et al.* 2006).

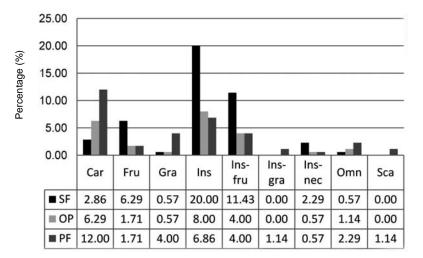


Figure 3: Relative abundance of different avian feeding guilds in three different habitat types: secondary forest (SF), oil palm plantation (OP) and paddy field (PF). *Notes:* Car=carnivore; Fru=frugivore; Gra=granivore; Ins=insectivore; Omn=omnivore; Sca=scavenger

The vegetation diversity and structure of a habitat are important determinants of the bird communities that occur in that habitat. Secondary forest is structurally complex, offers more niches, and has higher levels of plant and insect diversity. It can therefore support more bird species (Miller *et al.* 2004). Fewer species can occur in oil palm plantations and paddy fields because these

habitats are structurally simpler and offer fewer but different feeding niches (Fitzherbert *et al.* 2008; Koh & Wilcove 2008; Fujioka & Yoshida 2001).

More than 50% of the bird species were found exclusively in the secondary forest. They were categorised as forest-dependent bird species (Wells 1999). Secondary forests have several forest strata, composed of tree species whose number, size and composition varies among the strata. The observations reported by this study show that different bird species occupied different forest strata. Most raptors, such as the Crested serpent eagle (Spilornis cheela) and the Changeable hawk eagle (Spizaetus cirrhatus), inhabited the emergent layer. The canopy layer was dominated by species such as the Asian fairy bluebird (Irena puella), Gold-whiskered barbet (Megalaima chrysopogon), Blue-eared barbet (Megalaima australis) and Rhinoceros hornbill (Buceros rhinoceros). These species usually inhabited the upper storey of the forest, where they commonly perched, foraged and nested. In the middle storey of the forest, the Oriental magpie robin (Copsychus saularis) and all of the Pycnonotidae recorded from the habitat were frequently observed and captured during the sampling period. Most of the babbler and prinia species were found frequently in the lower storey. These bird species are difficult to observe but can be identified from their calls.

Most of the birds found in the oil palm plantation were common species, adaptable to unfavourable environments. The oil palm plantation is categorised as an unfavourable environment owing to the low availability of food sources and the frequent disturbance caused by humans, especially during the fruit harvest (Aratrakorn *et al.* 2006). The results of the study demonstrated that bird species were fewest in number and least diverse in the oil palm plantation, compared with the secondary forest and the paddy field. Approximately 76% of the birds found in the secondary forest were not observed in the oil palm plantation. This finding is comparable with the results of other studies conducted in southern Peninsular Malaysia (Peh *et al.* 2005, 2006; Koh & Wilcove 2008). Woodpeckers, barbets, leafbirds and babblers are examples of groups that were well represented in the forest but absent or poorly represented in the plantation areas. These species are sensitive to habitat change and adapt poorly to disturbed environments (Wells 1999, 2007).

Paddy fields were the other type of monoculture present along most of the lower Kerian River. Many species of water birds and land birds were consistently found in this wetland habitat. These birds formed an avifauna whose composition was different from that of the bird assemblages found in the secondary forest or the oil palm plantation. Previous studies suggest that the manmade habitat of paddy fields is very well suited for water birds and land birds as a place to forage, breed and find shelter (Zou *et al.* 2006; Razafimanjato *et al.* 2007; Takahashi & Ohkawara 2007; Wood *et al.* 2010). Farming activities and paddy-growing seasons are considered to be the main factors that influence bird use and occurrence (Kelly *et al.* 2008; Ibáñez *et al.* 2010; King *et al.* 2010).

	Species	Secondary forest		Oil palm plantation	
Families		No. of individuals	%	No. of Individual	%
Strigidae	Collared-scops owl	_	_	1	1.17
Alcedinidae	Blue-eared kingfisher	_	_	6	13.04
Halcyonidae	White-throated kingfisher	_	-	5	10.87
Megalaimidae	Red-crowned barbet	1	1.89	-	-
Picidae	Buff-necked woodpecker	_	-	1	1.17
Pittidae	Blue-winged pitta	_	_	1	4.35
Chloropseidae	Lesser green leafbird	1	1.89	-	_
Pycnonotidae	Cream-vented bulbul	2	3.77	-	_
	Black-headed bulbul	6	13.11	_	-
	Olive-winged bulbul	2	3.77	9	19.57
	Red-eyed bulbul	8	15.09	1	1.17
	Stripe-throated bulbul	3	5.66	-	_
	Spectacled bulbul	1	1.89	-	_
	Yellow-vented bulbul	1	1.89	5	10.87
	Grey-cheeked bulbul	1	1.89	-	_
Dicruridae	Crow-billed drongo	1	1.89	-	_
Timaliidae	Grey-headed babbler	1	1.89	-	_
	Short-tailed babbler	2	3.77	-	_
	Puff-throated babbler	2	3.77	_	-
	Chesnut-winged babbler	2	3.77	-	-
	Pin-striped tit babbler	1	1.89	_	_
	White-bellied epornis	1	1.89	_	_
Cisticoladiae	Dark-necked tailorbird	3	5.66	_	_
	Common tailorbird	_	-	1	1.17
Muscicapidae	Yellow-rumped flycatcher	1	1.89	-	-
	Tickell's blue flycatcher	_	-	1	1.17
	Siberian blue robin	2	3.77	-	-
	Oriental magpie robin	1	1.89	8	17.39
	White-rumped shama	-	_	1	1.17
Rhipiduridae	Pied fantail	_	_	1	1.17
Laniidae	Brown shrike	_	-	1	1.17

Table 2: Bird species captured by mist-netting in secondary forest and oil palm plantation,

 Kerian River, Perak (February–April 2010).

		Secondary forest		Oil palm plantation	
Families	Species	No. of individuals	%	No. of Individual	%
Sturnidae	Jungle myna	-	_	1	1.17
Nectariniidae	Little spiderhunter	5	5.66	1	1.17
	Brown-throated sunbird	_	_	1	1.17
Dicacidae	Orange-bellied flowerpecker	2	3.77	-	-
	Yellow-breasted flowerpecker	1	1.89	-	-
	Scarlet-backed flowerpecker	2	3.77	-	-
Estrildidae	White-rumped munia	1	1.89	_	_
Total of individual		106	100	46	100

Table 2: (continued)

Mist-netting

In the secondary forest, the point-count method and mist-netting together revealed a total of 80 species. Of these species, 72 (90%) were detected by the point-count method and 26 species (32.5%) were captured by mist-netting. Eight of these 80 species (10%) were not detected by the point-count method, and 54 (67.5%) were not captured by mist-netting. Only 18 species (22.5%) were detected by both methods.

In the oil palm plantation, the point-count method and mist-netting together detected a total of 50 species. The point-count method detected 49 of these species (98%). Seventeen (34%) of the 50 species were captured by mist-netting. One species (2%) was not detected by the point-count method, whereas 33 of the species (66%) were not captured by mist-netting. Sixteen species (32%) were detected by both methods.

The findings of this study confirm the conclusions of Zakaria and Rajpar (2010) that the point-count method produces better results and is more efficient than mist-netting. In the secondary forest, mist-netting identified additional species not detected by the point-count method. However, the point-count method succeeded in detecting most species in that habitat. This result supports the conclusion by Derlindati and Caziani (2005), and Wang and Finch (2002) that mist-netting helps to increase the detection of bird species in complex vegetation structure. Our study showed that if the vegetation structure is relatively simple, the point-count method is able to detect almost all of the birds present in the habitat. For example, the point-count method failed to detect only one species present in the oil palm plantation.

Feeding Guilds

Variation in vegetation structure influences the distribution of bird feeding guilds (Pearman 2002). The secondary forest, the oil palm plantation and the paddy fields furnished food sources suitable for different kinds of bird feeding guilds.

The insectivore, insectivore-frugivore and frugivore species decreased as the forest was converted to a monoculture plantation, whereas the carnivore, granivore and omnivore species increased. This finding is comparable with those of other studies that have found a positive relationship between the abundance of insectivores and relatively undisturbed habitat. Furthermore, the abundance of carnivores and granivores was shown to be significantly higher in disturbed environments (de longh & Van Weerd 2006; Chettri *et al.* 2005; Zakaria *et al.* 2005; Fujioka & Yoshida 2001; Lombardini *et al.* 2001; Sekercioglu *et al.* 2002).

A habitat having dense vegetation, i.e., one in which the density of trees is higher and their basal areas are greater, is very suitable for insects (Chettri *et al.* 2005). Insects are strongly favoured by moist conditions and dense foliage (Erwin 2001). Thus, insectivorous birds were abundant in the secondary forest, where their food was abundant. The observed abundance of insectivore-frugivores and frugivores in the secondary forest indicates that fruits were sufficiently available in this habitat. Most of the insectivore-frugivore species belonged to the Pycnonotidae. This group of birds is adaptable to the seasonal availability of fruits. They can shift to insectivory and are therefore good colonising species (Zakaria *et al.* 2005). Frugivores feed on a variety of fruits widely available within the secondary forest. Fruit selection by frugivorous birds is influenced by colour (Gautier-Hion *et al.* 1985), seed size and number (Levey 1987a), nutrient content (Levey 1987b; Herrera 1982) and fruiting arrangement (Levey *et al.* 1984; Denslow & Moermond 1982).

The presence of carnivorous species in the oil palm plantation was primarily influenced by the availability of their food sources. This finding is consistent with the results of a study in southern Portugal showing that the number of carnivorous species or predators increased in proportion to the number of prey (Lourenço & Sergio 2006). Prey species such as shrews, snakes and rats are among the food sources available in oil palm plantations. Previous studies have found that shrews are the preferred prey of many raptors worldwide (Bose & Guidali 2001; McGhie 2001; Lovari et al. 1976; Glue 1974). Moreover, the noise made by shrews and their territorial behaviour make them vulnerable to predation and tend to attract predators. Omnivorous bird species were the next most-abundant species in the oil palm plantation. The Yellow-vented bulbul (Pycnonotus goiavier), the Jungle myna (Acridotheres fuscus) and the Common myna (Aplonis tristis) represented common bird species whose diets included a broad range of food items. These birds consume a variety of animals and plants. In the oil palm plantation, the omnivorous birds prefer the pericarp of the oil palm fruit, insects such as Dermaptera, Hymenoptera, Isoptera, Orthoptera and Coleoptera, and leeches and snails (Arshad et al. 2000). Their wide dietary range allows them to adapt if their preferred food sources become scarce.

Water birds of various species have been found in paddy fields in a number of countries worldwide, including Korea, Japan, China, the United States, Indonesia and India (Fujioka *et al.* 2010; Pierluissi *et al.* 2010; Elphick 2008; Fasola *et al.* 2004). Birds belonging to aquatic families were common or abundant at the study's paddy field site in Bandar Baharu, Kedah. Among the primary food items in the diets of these birds were small invertebrates, fish, snakes and rodents. Stafford *et al.* (2010) indicate that the diets of most water

birds found in paddy fields consist of benthic and surface-dwelling invertebrates and aquatic vertebrates. In addition, paddy fields offer many food sources that attract large numbers of carnivorous species, e.g., members of the familes Ardeidae, Accipitrinae, Tytonidae and Strigidae. Insectivorous species were also common in the paddy field because the area is a temporary wetland in which many insect species breed (Kato *et al.* 1952) and complete their life cycles. The abundant insects in the paddy field support the insectivorous species. Immediately prior to the harvesting season, the rice ripens and attracts granivorous species, such as the White-rumped munia (*Lonchura striata*) and the Scaly-breasted munia (*Lonchura punctulata*). The dry fields and the grain remaining after harvesting were used for feeding by many bird species, primarily granivores (Maeda 2001).

CONCLUSION

The conversion of forest to oil palm plantation or to paddy fields causes changes in bird diversity and variation in the distribution of avian feeding guilds. Secondary forest continues to represent an important habitat for forestdependent birds, whereas oil palm plantations are inhabited by common species. Paddy fields potentially provide a habitat that sustains various types of water birds. Because the existing data on birds in Malaysian paddy fields are insufficient, further studies of birds in paddy fields should be conducted.

ACKNOWLEDGEMENT

This study was funded by Universiti Sains Malaysia (USM) Research Grant (815019). Transportation was furnished by the School of Biological Sciences, USM. The first author was partially supported by a Graduate Fellowship Scheme from the Institute for Graduate Studies, USM.

REFERENCES

- Aratrakorn S, Thunhikorn S and Donald P F. (2006). Changes in bird communities following conversion of lowland forest to oil palm and rubber plantations in southern Thailand. *Bird Conservation International* 16(1): 71–82.
- Arshad M I, Zakaria M, Sajap A S and Ismail A. (2000). Food and feeding habits of red junglefowl. *Pakistan Journal of Biological Sciences* 3(6): 1024–1026.
- Bose M and Guidali F. (2001). Seasonal and geographic differences in the diet of the barn owl in an agro-ecosystem in northern Italy. *Journal of Raptor Research* 35(3): 240– 246.
- Chettri N, Deb D C, Sharma E and Jackson R. (2005). The relationship between bird communities and habitat. *Mountain Research and Development* 25(3): 235–243.

- Danielsen F and Heegaard M. (1995). Impact of logging and plantation development on species diversity: A case study from Sumatra. In O Sandbukt (ed.). *Management of Tropical Forests: Towards an Integrated Perspective.* Oslo, Norway: Centre for Development and the Environment, University of Oslo, 73–92.
- de longh H H and van Weerd M. (2006). *The use of avian guilds for the monitoring of tropical forest disturbance by logging.* Wageningen, Netherlands: Tropenbos International, 17.
- Denslow J S and Moermond T C. (1982). The effect of accessibility on rates of fruit removal from tropical shrubs: An experimental study. *Oecologia* 54(2): 170–176.
- Derlindati E J and Caziani S M. (2005). Using canopy and understory mist nets and point counts to study bird assemblages in Chaco forests. *The Wilson Bulletin* 117(1): 92– 99.
- Dobson A P, Bradshaw A D and Baker A J M. (1997). Hopes for the future: Restoration ecology and conservation biology. *Science* 277(5325): 515–522.
- Elphick C S. (2008). Landscape effects on waterbird densities in California rice fields: Taxonomic differences, scale-dependence, and conservation implications. *Waterbirds* 31(1): 62–69.
- Erwin T L. (2001). Tropical forests: Their richness in Coleoptera and other arthropod species. In R L Chazdon and T C Whitmore (eds.). Foundations of tropical forest biology: Classic papers with commentaries. Chicago: University of Chicago Press.
- Fasola M, Galeotti P, Dai N, Dong Y and Zhang Y. (2004). Large numbers of breeding egrets and herons in China. *Waterbirds* 27(1): 126–128.
- Fitzherbert E B, Struebig M J, Morel A, Danielsen F, Brühl C A, Donald P F and Phalan B. (2008). How will oil palm expansion affect biodiversity? *Trends in Ecology and Evolution* 23(10): 538–545.
- Fujioka M, Lee D S, Kurechi M and Yoshida H. (2010). Bird use of rice fields in Korea and Japan. *Waterbirds* 33(1): 8–29.
- Fujioka M and Yoshida H. (2001). The potential and problems of agricultural ecosystems for birds in Japan. *Global Environmental Research* 5(2): 151–161.
- Gautier-Hion A, Duplantier J M, Quris R, Feer F, Sourd C, Decaux J P *et al.* (1985). Fruit characters as a basic of fruit choice and seed dispersal in a tropical forest vertebrate community. *Oecologia* 65(3): 324–337.
- Gibbons D W, Hill D and Sutherland W J. (1996). Birds. In W J Suntherland (ed). *Ecogical census techniques*. NY, USA: Cambridge University Press, 243–248.
- Glue D E. (1974). Food of the barn owl in Britain and Ireland. Bird Study 21(3): 200-210.
- Gray M A, Baldauf S L, Mayhew P J and Hill J K. (2007). The response of avian feeding guilds to tropical forest disturbance. *Conservation Biology* 21(1): 133–141.
- Harris G M and Pimm S L. (2004). Bird species' tolerance of secondary forest habitats and its effects on extinction. *Conservation Biology* 18(6): 1607–1616.
- Herrera C M. (1982). Seasonal variation in the quality of fruits and diffuse coevolution between pants and avian dispersers. *Ecology* 63(3): 773–785.
- Ibáñez C, Curcó A, Riera X, Ripoll I and Sánchez C. (2010). Influence on birds of rice field management practices during the growing season: A review and an experiment. Waterbirds 33(1): 167–180.
- Johns A D. (1991). Responses of Amazonian rain forest birds to habitat modification. *Journal of Tropical Ecology 7*(4): 417–437.
- Kato M, Matsuda T and Yamashita Z. (1952). Associative ecology of insects found in the paddy field cultivated by various planting forms. *The Sciences Reports of the Tohoku University*, 4th Series (Biology) 19: 291–301.
- Kelly J P, Stralberg D, Étienne K and McCaustland M. (2008). Landscape influence on the quality of heron and egret colony sites. Wetlands 28(2): 257–275.

- King S, Elphick C S, Guadagnin D, Taft O and Amano T. (2010). Effects of landscape features on waterbird use of rice fields. *Waterbirds* 33(1): 151–159.
- Koh L P and Wilcove D S. (2008). Is oil palm agriculture really destroying tropical biodiversity? *Conservation Letters* 1(2): 60–64.
- Levey D J. (1987a). Seed size and fruit-handling techniques of avian frugivores. *The American Naturalist* 129(4): 471–485.

_____. (1987b). Sugar-tasting ability and fruit selection in tropical fruit-eating birds. *The Auk* 104(2): 173–179.

- Levey D J, Moermond T C and Denslow J S. (1984). Fruit choice in neotropical birds: The effect of distance between fruits on preference patterns. *Ecology* 65(3): 844–850.
- Lim H C and Sodhi N S. (2004). Responses of avian guilds to urbanisation in a tropical city. *Landscape and Urban Planning* 66(4): 199–215.
- Lombardini K, Bennetts R E and Tourenq C. (2001). Foraging success and foraging habitat use by cattle egrets and little egrets in the Camargue, France. *Condor* 103: 38–44.
- Lourenco R and Sergio F. (2006). The food habits of Eurasian Eagle-owls in southern Portugal. *Journal of Raptor Research* 40(4): 297–300.
- Lovari S, Renzoni A and Fondi R. (1976). The predatory habits of the barn owl (*Tyto alba* Scopoli) in relation to the vegetation cover. *Bolletino di Zoologie* 43(1–2): 173–191.

Maeda T. (2001). Patterns of bird abundance and habitat use in rice fields of the Kanto Plain, central Japan. *Ecological Research* 16(3): 569–585.

- McGhie H. (2001). Diet of barn owl in East Ross and East Ness. Scottish Birds 22(2): 92– 103.
- McMorrow J and Talip M A. (2001). Decline of forest area in Sabah, Malaysia: Relationship to state policies, land code and land capability. *Global Environmental Change* 11(3): 217–230.
- Miller J R, Dixon M D and Turner M G. (2004). Response of avian communities in largeriver floodplains to environmental variation at multiple scales. *Ecological Applications* 14(5): 1394–1410.
- Pearman P B. (2002). The scale of community structure: Habitat variation and avian guilds in tropical forest understory. *Ecological Monographs* 72(1): 19–39.
- Peh K S H, de Jong J, Sodhi N S, Lim S L H and Yap C A M. (2005). Lowland rainforest avifauna and human disturbance: Persistence of primary forest birds in selectively logged forests and mixed-rural habitats of southern Peninsular Malaysia. *Biological Conservation* 123(4): 489–505.
- Peh K S H, Sodhi N S, de Jong J, Sekercioglu C H, Yap C A M and Lim S L H. (2006). Conservation value of degraded habitats for forest birds in southern Peninsular Malaysia. *Diversity and Distributions* 12(5): 572–581.
- Pierluissi S, King S L and Kaller M D. (2010). Waterbird nest density and nest survival in rice fields of Southwestern Louisiana. *Waterbirds* 33(3): 323–330.
- Rappole J H and McDonald M V. (1994). Cause and effect in population declines of migratory birds. *The Auk* 111(3): 652–660.
- Razafimanjato G, Sam T S and Thorstrom R. (2007). Waterbird monitoring in the Antsalova region, western Madagascar. *Waterbirds* 30(3): 441–447.
- Robson C. (2008). A field guide to the birds of South-East Asia. London: New Holland Publisher Ltd.
- Sekercioglu Ç H, Ehrlich P R, Daily G C, Aygen D, Goehring D and Sandí R F. (2002). Disappearance of insectivorous birds from tropical forest fragments. *Proceedings of the National Academy of Sciences* 99(1): 263–267.
- Stafford J D, Kaminski R M and Reinecke K J. (2010). Avian foods, foraging and habitat conservation in world rice fields. *Waterbirds* 33(1): 133–150.

- Takahashi M and Ohkawara K. (2007). Breeding behavior and reproductive success of Grey-headed Lapwing Vanellus cinereus on farmland in central Japan. *Ornithological Science* 6(1): 1–9.
- Waltert M, Mardiastuti A and Muhlenberg M. (2004). Effects of land use on bird species richness in Sulawesi, Indonesia. *Conservation Biology* 18(5): 1339–1346.
- Wang Y and Finch D M. (2002). Consistency of mist netting and point counts in assessing landbird species richness and relative abundance during migration. *The Condor* 104(1): 59–72.
- Wells D R. (2007). *The birds of the Thai-Malay Peninsular: Passerines,* vol. 2. London: Academic Press.

_____. (1999). *The birds of the Thai-Malay Peninsular: Non-passerines*, vol. 1. London: Academic Press.

- Wood C, Qiao Y, Li P, Ding P, Lu B and Xi Y. (2010). Implications of rice agriculture for wild birds in China. *Waterbirds* 33(1): 30–43.
- Zakaria M, Leong P C and Yusuf M E. (2005). Comparison of species composition in three forest types: Towards using bird as indicator of forest ecosystem health. *Journal of Biological Sciences* 5(6): 734–737.
- Zakaria M and Rajpar M N. (2010). Bird species composition and feeding guilds based on point count and mist netting methods at the Paya Indah Wetland Reserve, Peninsular Malaysia. *Tropical Life Sciences Research* 21(2): 7–26.
- Zhijun W and Young S S. (2003). Differences in bird diversity between two swidden agricultural sites in mountainous terrain, Xishuangbanna, Yunnan, China. *Biological Conservation* 110(2): 231–243.
- Zou F, Yang Q, Dahmer T, Cai J and Zhang W. (2006). Habitat use of waterbirds in coastal wetland on Leizhou Peninsula, China. *Waterbirds* 29(4): 459–464.